


Section 3

BOOKS

Free Campsites Travel Books Australian Travel Maps & Guides Camp Cooking Travelling with Dogs **DIY Guides**



The Ultimate RV Accessories Guide



2024 Edition. The ultimate spare parts guide for the RV, caravan and motorhome enthusiast.

The Ultimate RV Accessories Guide - 1205


Guide To Free Campsites



The 2024 edition as has over 2200 listings of free and low cost campsites around Australia including the facilities available. Also contains over 1000 Pet Friendly campsites. The magazine also includes maps, GPS co-ordinates, contact numbers and other useful information which the traveller needs while exploring this great country of ours

Guide To Free Campsites - 1207

Camps Australia Wide Standard A4 12th Edition






Discover hidden gems in every corner of Australia with Camps 12 - with more focus on free and low-cost sites than ever before. This A4 format is more compact to save space on the road and doesn't include photos or larger text and maps.

Backed by over 30 years of research and over 1.4 million guidebooks sold, this is the most trusted and comprehensive resource for freedom and low-cost camping in Australia

Spiral bound for lie-flat reading on the road.

Camps Australia Wide B4 Easy Read 12th Edition



Discover hidden gems in every corner of Australia with Camps 12 - with more focus on free and low-cost sites than ever before. This B4 format includes full colour site photos, and larger text and maps for easy reading on the road.

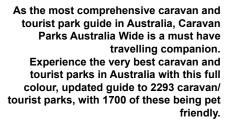
Includes every camp site type, including unique outback and remote camping sites, farm stays and show grounds, national park and state forest sites, selected caravan parks, pet friendly sites and more across Australia.

Spiral bound for lie-flat reading, and with easy to identify site symbols, planning your next adventure has never been easier!

Camps Australia Wide B4 Easy Read 12th Edition - 1215

Camps 11 Spiral Bound - 1210


Caravan Parks 6 Australia Wide Spiral Bound A4





Caravan Parks 6 Australia Wide Spiral Bound A4 - 1220

Australia Road & 4WD Atlas







B4 Large Size Spiral Bound

Featuring trusted Hema mapping for all of Australia, the Hema Road & 4WD Atlas is the definitive travel guide for tourers and adventurers. Hema atlases feature more information useful to travellers, including 4WD tracks, campsites, caravan parks, rest areas, 24-hour fuel and points of interest.

This edition contains more mapping than ever before, which is enhanced by a striking new cartographic style that's incredibly easy to read. Included in this is up-to-date mapping for Australia's biggest 4WD destinations: Cape York, Fraser Island, the Top End, the Kimberley, the Pilbara, Central Australia, High Country Victoria and the Flinders Ranges.


A handy distance grid, national park guide, list of accredited information centres and a complete index are also included to assist with trip planning and navigation, making it the perfect tool for guiding tourers, campers, road trippers and offroaders throughout Australia.

Key Features

Detailed 4WD tracks
Fuel
Points of interest
National parks
Campsites
Caravan parks
Rest areas
Road distances
Fully indexed

Australia Road & 4WD Atlas - 1248

Explore Australia By Caravan & Motorhome




Now in its fifth edition, Explore Australia by Caravan and Motorhome is better than ever!

This caravanning bible now includes an additional 400 caravan park listings, bringing the total list to over 1000 for caravan parks from around the country. For every listing, there are new symbols to highlight if a park is dog-friendly, if there is a dump point available, and if the park is a member of a major caravan organisation (BIG4, Top Tourist Parks, Family Parks and Oz Parks)

Explore Australia By Caravan & Motorhome - 1250

Australia Touring Atlas



The Australia Road & 4WD Touring Atlas contains comprehensive atlas mapping and detailed city maps to equip travellers who want to explore Australia. Pinpointed on the atlas mapping are camping and rest areas, caravan parks, 24-hour fuel, roadhouses, overnight camps and more. CBD, suburbs and throughroads maps of Australia's state and territory capitals make visiting the major cities simple, while distance grids, a national park guide

Australia Touring Atlas - 1261

Bush Camping With Dogs



Bush Camping with Dogs is a comprehensive guide to the best dog-friendly campsites and parks across Australia. This 208 page guide includes over 1200 dog friendly campsites and 500 parks, forests and rest areas.

Bush Camping With Dogs - 1278


Camping Guide to Victoria



A comprehensive listing of more than 150 parks, forests and reserves where you can pitch your tent, roll out your swag or unhitch your van.

Camping Guide to Victoria -1281

Cape York Atlas and Guide



The atlas mapping is completely updated, tailored to guide four-wheel drivers and featuring detailed mapping of The Tip. Each of the 15 4WD Tracks contain inset maps to go with the Cape York mapping, in addition to a first-hand walkthrough, trip grading, longest distance without fuel, permits and contact details.

Cape York Atlas & Guide -1283

Make Trax 2 Free Camps Australia

Including Road Atlas




Make Trax 2 FREE Camps Australia including Road Atlas is the essential guide to Australia's free and low cost camp sites. With 2567 free and budget sites around Australia listed.

Whether you're a 'grey nomad' planning your dream, once-in-a-lifetime adventure trip into Australia's great outdoors, or a seasoned camper looking for the very best locations to stay, Make Trax FREE Camps Australia is the essential book to own and carry with you on your journey.

> Free Camps Australia **Including Road Atlas - 1275**

Make Trax 2 Free Camps Australia

Including Location Atlas




Make Trax 2 FREE Camps Australia including Location Atlas is the essential guide to Australia's free and low cost camp sites. With 2567 free and budget sites around Australia listed.

Whether you're a 'grey nomad' planning your dream, once-in-a-lifetime adventure trip into Australia's great outdoors, or a seasoned camper looking for the very best locations to stay, Make Trax FREE Camps Australia is the essential book to own and carry with you on your journey.

> Free Camps Australia Including Location Atlas - 1276

Hema Australia Handy Atlas



The Australia Handy Atlas is the ultimate resource for exploring Australia, featuring comprehensive Hema maps filled with touring information. Pinpointed are caravan parks, camping and rest areas, 24-hour fuel, oadhouses, overnight camps and more.


Australia Handy Atlas - 1279

Australian Bush Cooking



From roasts to rissoles, salads to savouries and dampers to desserts, **Australian Bush** Cooking will help bring a tempting new twist to you camp cooking.


Australian Bush Cooking - 1284 The Kimberly Atlas & Guide



An outdoor guidebook and road atlas for discovering the Kimberley region, featuring the Top 10 4WD Trips.

The Kimberly Atlas & Guide - 1289


The Camping Cookbook



Includes easy yet delicious recipes colour photography and a suggested guide for packing and carrying ingredients.

The Camping Cookbook - 1290

4WD Treks Close to Melbourne



Whether you are looking for an easy trek for a family outing or a serious off-road adventure, 4WD Treks Close to Melbourne is your passport to some of the best picnic, walking, camping, swimming, fishing and four-wheel drive destinations on Melbourne's doorstep.

4WD Treks Close to Melbourne - 1291


Go-To Guide for Caravans



An Informative introductory guide to; Trip Planning Preparation **Equipment &** Gadgetry Maintenance & DIY Safety & Security Food & Frivolities Inspiring **Destinations**

Go-To Guide for Caravans - 1293

Go-To Guide for Campers



An Informative introductory guide to; Trip Planning Preparation **Equipment &** Gadgetry Maintenance & DIY Safety & Security Food & Frivolities Inspiring Destinations

Go-To Guide for Campers - 1294

Go-To Guide for Motorhomes



An Informative introductory guide to: **Trip Planning** Preparation **Equipment &** Gadgetry Maintenance & DIY Safety & Security Food & Frivolities Inspiring **Destinations**

Go-To Guide for Campers - 1295